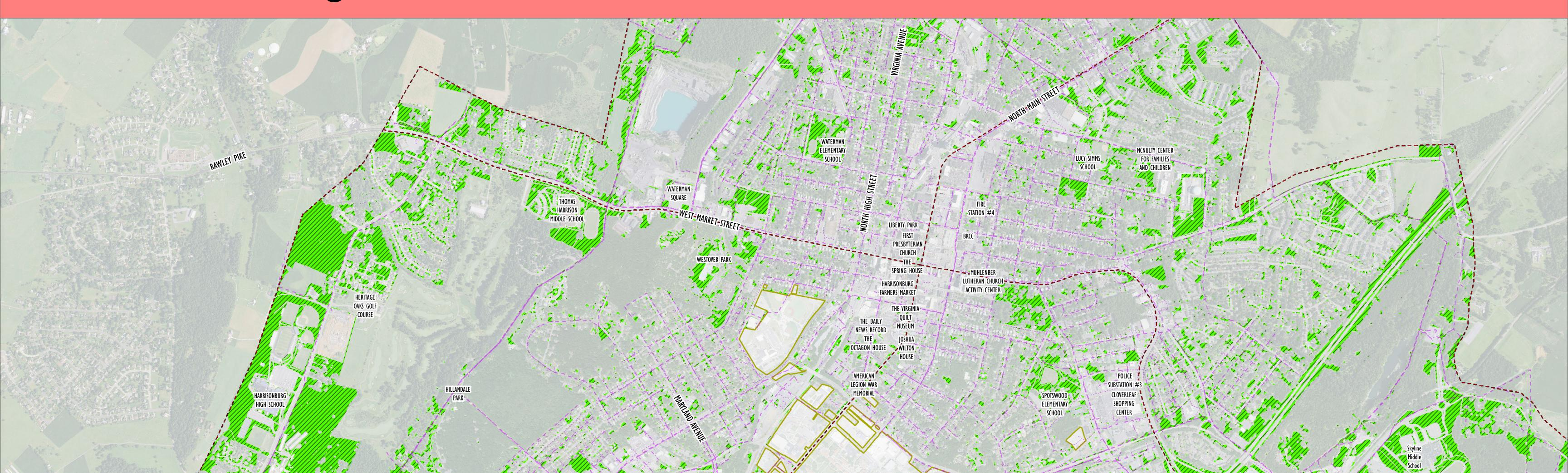
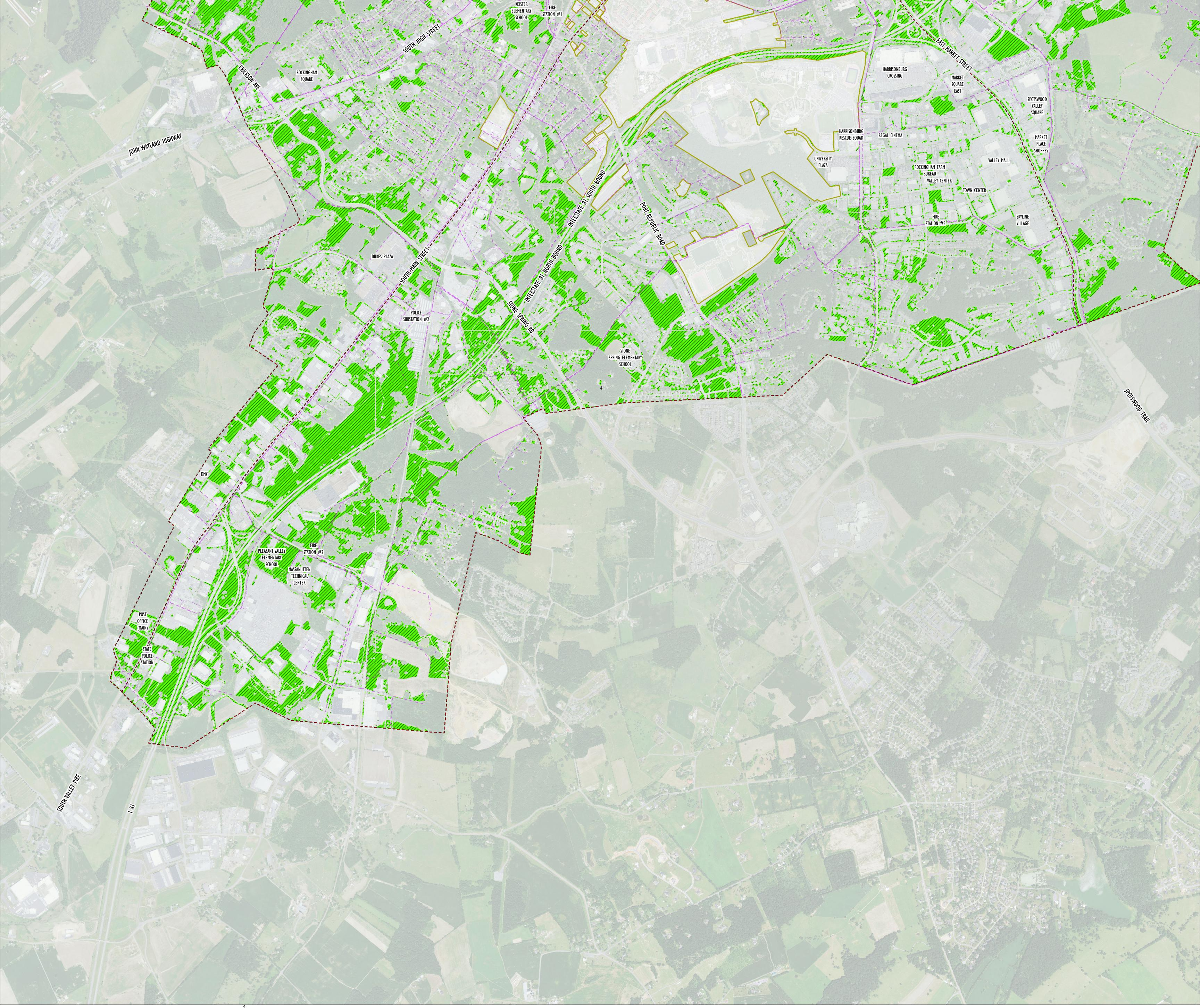
Possible Planting Area on Pervious Surfaces: Quadrant 4





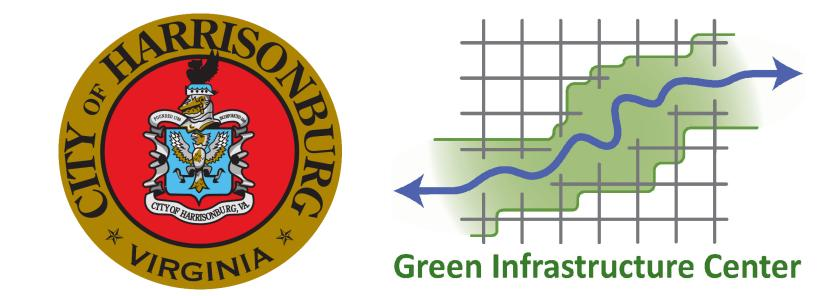
----- Stormwater Mapping Quadrants JMU Property Possible Planting Area on Pervious Surfaces

DRAFT, May 2017

Overhead Utilities

Primary

Secondary



| 1/2 21/2 1/2 I/4 2 Miles